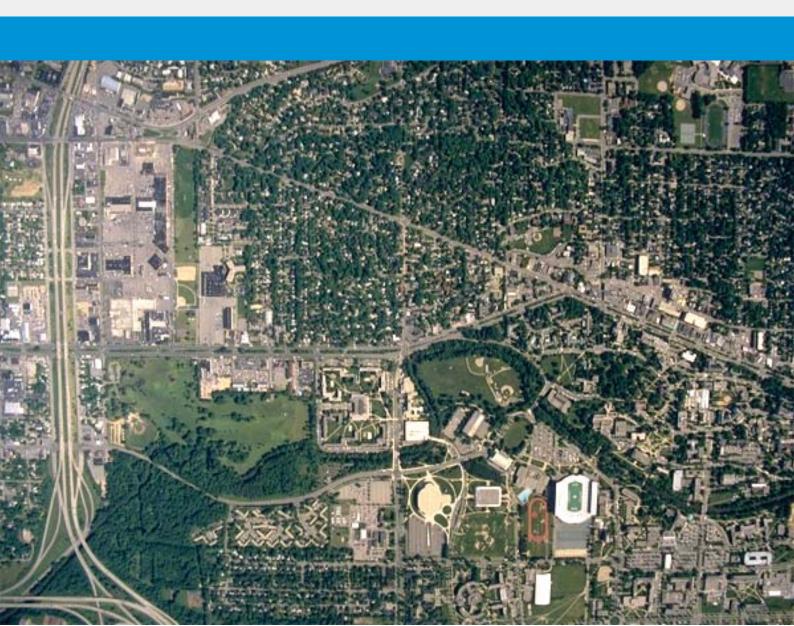




Stesalit

GEOSPATIAL TECHNOLOGY SOLUTIONS

Stesalit adds spatial information as a dimension to your decision making process helping in improved business processes. Stesalit utilizes its combined experience of over 100 years to deliver cost effective data management, smooth workflow and operational excellence.



OVERVIEW

Globally, Stesalit provides end to end spatial solutions to customers by providing platform independent, fully integrated business solution. Our experience with packaged GIS technologies and open standards enables us to provide state-of-the-art solutions for business needs

WHY STESALIT

Stesalit leverages its domain expertise and internationally recognized quality processes **SEI-CMMi Level 3** and **ISO 9001-2008** and **ISO 27001 : 2005** to provide superior quality solutions in the GIS space.

Experience in global implementation of geospatial solutions, with rich domain experience of diverse industry verticals such as Utilities (Water & waste water, Power, Oil & Gas), Telecommunication, Defense and Internal Security, Natural Resources & Environmental Management, Local Administrative & Urban Planning Development, Land Information System, Transportation and Healthcare. Stesalit has enormous experience in executing various types of GIS projects viz. data conversion projects, data migration projects, consulting, system implementation, system integration with a variety of enterprise technology platforms.

Strategic alliances with geospatial technology majors such as ESRI, SpaceImaging, Imajnet, Oracle Spatial, BAE Systems, Intergraph, HP, Dell, Gallium, Neo, Solute to build best in class solutions customized and developed for customer specific requirements.

Operational excellence approach to ensure customer satisfaction. With metrics involving measures of performance such as project delivered on time, on budget, with no defects (first time right), customer satisfaction is measured

Focus on innovation with solutions accelerators, innovation labs and new methodologies.

India based multi-locational delivery center across multiple states, leverage the skills of the professionals, dedicated infrastructure, and engineering management capabilities for delivering solutions across all stages of product development. Along with apt inputs, they bring in economies of scale over shorter periods, facilitate standardization of processes using quality methodologies and hence help in reducing Total Cost of Ownership (TCO).

SERVICES

Consulting

- · GIS Implementation Road Map
- GIS Technology Evaluation
- · GIS Transformation Planning
- System Upgrade Consultancy
- · Application/Data Migration Strategy
- Business System Integration Study

Spatial Data Services

- · Spatial Data Conversion
- Survey Data Integration
- 3D Modeling and Lidar Data Services
- PLS CAD Data Processing

- Satellite / Aerial Image Processing
- Digital Orthorectification
- Data Audits
- · CAD to GIS Conversion

Design Development And Implementation

- · Customized GIS Data Model
- Custom Application Development
- · Integration with Business Systems
- Deployment and User Training

Spatial Analytical Services

- Address Geocoding Services
- Maps and Reports

Operation and Maintenance Support

- Management Services
- Onsite Technical Resource Placement
- System and Product Maintenance

VERTICALS

- Agriculture
- Transport
- Urban Development / 3D Modelling
- Health
- Defense
- Environment

- IT & E-Governance
- Power & Utility
- Municipal IT & Solution

- GIS & Web Application Development
- GIS & Remote Sensing
- Forestry / Sustainable Development
- Water & Waste Management

- Flooding / Coastal Monitoring
- Mountain / Cliff Mapping
- Scientific Research / Archeology
- Power line Line Mapping
- High Accuracy Topography
- National Coverage / Land Mapping



SOI LITIONS

WebGIS based Pest mapping with Real Time Data updation using handheld PDA developed by National Center for Integrated Pest Management (NCIPM) Directorate of Plant Protection, quarantine & Storage, Supply of GPS enabled pest monitoring data loggers for CIPMCs of the Directorate of PPQS, **Faridabad** Faridabad Supply of GPS enabled pest monitoring data loggers **Directorate of Agriculture & Food Production** Bidhan Chandra KrishiVishwavidalaya (BCKV) Supply and maintenance of GPS based data logger and web based software for e-monitoring of agricultural statistics, pest and disease West Bengal, Dept. of Agriculture Supply / Procurement of Data loggers (GPMDS) Coding, Testing and documentation for Image Exploitation software and test software Aeronautical Development Establishment (ADE) Development of Image Processing software for Military Going Map Updation (GOMU) Defence Terrain Research Laboratory (DTRL) Geo-spatial Database Creation Defence Terrain Research Laboratory (DTRL) Procurement of Software for Isohvetal Analysis & Estimation of Areal Rainfall over river basins India Meteorological Dept. (IMD) with GIS Base Indian Institute of Technology, Guwahati Topographical Survey near Games Village Area of Guwahati & Production of Map Empanelment of firms remote sensing, GIS, Web enabled GIS & software **Orissa Remote Sensing Application Centre** DEM editing & Ortho image generation using WV -II stereo digital data for four district of Orissa **Orissa Remote Sensing Application Centre** under NLRMP project. DEM editing & Ortho product generation from the controlled & quality checked photogrammetric **Orissa Remote Sensing Application Centre** block of Maharashtra State. North Eastern Space Application Centre (NESAC) Land use/ Land cover mapping in Meghalaya North Eastern Space Application Centre (NESAC) Groundwater prospect mapping Preparation of LULC maps at 1:10k scale at level III for 1775.90 sq km in South Garo Hills districts North Eastern Space Application Centre (NESAC) of Meghalaya North Eastern Space Application Centre (NESAC) Preparation of LULC maps at 1:10k scale at level III hills for 3351 sq km of Arunachal Pradesh. **Arunachal State Remote Sensing Application Centre** Prepare ground water prospect maps on 1: 50,000 scale covered by approx 45 toposheets M.N Dastur Preparation of Thematic Maps of land use pattern, digitization of geological plan & Web GIS Preparation of Village Maps with census data attachment for Bihar, Orissa, Jharkhand and NE Hindustan Lever

Beharampore Municipality Naihati Municipality Kachrapara Municipality Jharkhand IT Dept.

Ghaziabad Development Authority

Central Mining Research Institute

West Bengal Health & Family Welfare Dept.(NRHM)

West Bengal Health & Family Welfare Dept.(NRHM)

GIS based e-Governance Solution GIS based e-Governance Solution GIS based e-Governance Solution Grievance management System

Generation of Landuse map for EIA

facilities through form-based mobile application

web-based application for comprehensive MIS

Auto Detection of Constructions through Satellite Imageries

Bilaspur Municipal Corporation

West Bengal Surface Transport Corporation (WBSTC) Raipur Nagar Nigam Transport Ltd.

Raipur Nagar Nigam Transport Ltd.

Chennai Metropolitan Water Supply and Sewerage Board

Mangalore City Corporation

Installation, commissioning & Maintenance of Global Positioning (Tracking) System on Vehicles Vehicle Tracking System & Passenger Information System

Comprehensive web-based MIS solution for collection of information received from different health

GPS/GIS-based solution for mobile health camps for tracking service delivery in remote areas and

Implementation of Vehicle Tracking System & Passenger Information System for RNNTL buses

Fixing and Monitoring of GPS system for Vehicles

Providing and maintaining Global Positioning System (GPS) for monitoring the movement of Water Tanker Lorries for efficient monitoring and management of water supply systems

Offsite Real time Monitoring System (OSRT) Vehicle Tracking system and SMS based public grievance Re-addresal System towards monitoring Mangalore City Corporations Municipal Solid Waste Management

SOI UTIONS

Mangalore Electricity Supply Company (MESCOM)

Gujarat Energy Transmission Corporation Ltd. (GETCO) Gujarat Energy Transmission Corporation Ltd. (GETCO) Power and Electricity Department of State of Mizoram Rural Electrification Corporation (REC)

Asset Management and Geo-database Creation of proposed 33/11 KV substations, 33 KV lines along with updation of data

Gujarat Energy Transmission Corporation Ltd. (GETCO) Asset Management and Geo-database Creation of 400 KV & 220 KV Transmission lines Asset Management and Geo-database Creation of 132 KV Transmission lines Asset Management and Geo-database Creation of 66 KV Transmission lines GIS Mapping of Electrical assets Under RGGVY Schemes for Mizoram Empanelled for Application Software Consultant for Power Utilities

RECPDCL

Rural Electrification Corporation (REC) Rural Electrification Corporation (REC)

Arunachal Remote Sensing Agency Siemens

Bhabha Atomic Research Center (BARC)

Bharat Heavy Electrical Limited (BHEL) Madhya Gujarat Vij Company Limited (MGVCL) Indian Oil Corporation Ltd (IOCL)

Major OEM for High Current Power Supplies

Madhopur& Bikaner districts of Rajasthan

Design, Manufacture, Supply and Erection of Transformers and Electrical equipment Updation of GIS Consumer Indexing and asset mapping by GPS Survey Pipeline Information Management System

GPS Survey of Entire Power Network & Supply and Installation of GIS Software

Carrying out GPS Survey of dhanies under Jaipur, Dhaulpur, Bharatpur, Alwar, Sikhar,

Singareni Collieries Company Limited

Assam Electronics Development Corporation Limited (AMTRON)

Survey of India SIPMIU, Tripura

Govt of Orissa SC & ST Development Department

Tamil Nadu Biodiversity Conservation and greening Project.

Kolkata Municipal Corporation

Madhya Pradesh Council of Science & Technology

GPS Survey and Mapping of land use of the Mining lands owned by the Singareni Collieries Company Limited

Development of Opensource DeskGIS & WebGIS (www.amtron.in)

Asset Management of Electrical Utilities in 5 districts of Uttar Pradesh

GIS Based Electrical Asset Mapping for Andhra Pradesh (APSDCL)

GPS Survey work for 2 feeders in Gwalior (LT & HT Lines)

Image (Toposheets & Aerial Photographs) Transaction Registry Supply, Installation, Testing & Commissioning of Bulk Flow Water Meters

Development of Web based software solution for monitoring achievement/academic progress for SSD department managed schools

Development of Software for Web enabled Management information System and Computerized Financial management and Accounting System for monitoring and evaluation

Development of Application software for MP- LADS & BEUP and Maintenance Services for a period of 15 months. Installation & Supply of Customized Web enabled spatial data search Query & Dissemination software.

Agartala Municipal Council (AMC) Ahmed Nagar Municipal Corporation

Korba Municipal Corporation Korba Municipal Corporation

Korba Municipal Corporation

Raipur Municipal Corporation

State Urban Development Agency, Raipur, Chhattisgarh

Silapathar Town Committee Silapathar Town Committee

Sikkim Urban Development & Housing Department

Punjab Municipal Infrastructure Development

Corporation

Hisar Municipal Corporation

GIS based Property Tax System for Agartala Municipal Council Integrated web-based municipal GIS system

Preparation of Detailed Project Report (DPR) for Slum under RAJIV AWAS YOJANA Preparation of Slum Free City Plan of Action (SFCPoA) for all Slums in KORBA city under RAJIV AWAS YOJANA

Preparation of Micro planning activities for all Slums in KORBA city under RAJIV **AWAS YOJANA**

Preparation of Slum Free City Plan of Action (SFCPoA) for all Slums in Raipur city under RAJIV AWAS YOJANA

Consultancy services for preparation of City sanitation plans for five cities (KORBA, BILASPUR, DURG, BHILAI and RAJNANDGAON) of Chhattisgarh state.

Preparation of Master Plan for Silapathar town

Preparation of City Development Plan for Silapathar town

Preparation of Slum Free City Plan of Action (SFCPoA) for all Slums in Shingtham, Jorthang, Namchi and Rangpo city under RAJIV AWAS YOJANA

Preparation of Slum Free City Plan of Action (SFCPoA) for all Slums in Patiala, Batala, Bhatinda and Jalalabad city under RAJIV AWAS YOJANA

Preparation of Slum Free City Plan of Action (SFCPoA) for all Slums in Hisar city under RAJIV AWAS YOJANA

Preparation of Slum Free City Plan of Action (SFCPoA) for all Slums in Murshidabad

city under RAJIV AWAS YOJANA

PARTIAL GLOBAL CUSTOMER LIST

Centermaps, United Kingdom

WebGIS Based Map Transaction using e Commerce

Localligence, U.S.A.

WEBGIS based Insurance Risk Management Software

One Map, U.S.A.

Preparation of Parcel & Precint Map for Counties of Texas at 1:1000 Scale

TechUnityInc, U.S.A.

Development of Application Software for Agricultural Management System using .Net Platform

CGIS, Government of QATAR

National Map Archival System (NMAP)

Eurotronics, Belgium

PhotoGrammetry Post Processing

GCPI, U.S.A.

Bio Species Mapping

Sewall ,U.S.A.

Preparation of Parcel & Precint Map for Barkley County at 1:1000 Scale

Terrasaurus, Canada

Photogrammetry Post Processing

Cicade, Belgium

Planimetric Mapping

Barcley, U.S.A.

Preparation of Parcel & Precint Map for Counties of Solano at 1:1000 Scale

Industrial Design Innovation ,U.S.A.

Engineering CAD & Modeling

Weston Solutions, U.S.A.

Preparation of Parcel & Precint Map for Barkley County at 1:1000 Scale

HEYCO Engineering, U.S.A.

Engineering CAD & Modeling

IGIS, Denmark

Geo Referencing of Aerial Images

Groundtruth Mapping Systems, Australia

Map Server Data Preparation

Gartrell Group

GIS Portal for Environmental Protection Agency of USA

Geomatica, Italy

Ortho Rectification

Lynx Information Systems, U.K.

Seismic Data Interpretation

Kelso Architects Inc.

Engineering CAD & Modeling

Map And Globe, U.S.A.

Preparation of Road Atlas Map for All Counties of Florida State

GEOIN, Italy

Image Processing Software for Automatic generation of Best Seamline generation on Multiple Overlapped TIFF Aerial Photographs

Geo Global, Portugal

Photogrammetry Post Processing

NEO Geomatics& Earth Observation Netherland

Change Signaling Using Aerial Photographs

East View Cartography, U.S.A.

Development of Geo-Portal















Geo-information solutions


































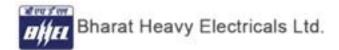




PARTIAL INDIAN CUSTOMER LIST











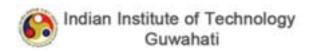
















Bidhan Chandra Krishi Viswavidyalaya





Mangalore City Corporation





Hindustan Lever Ltd.



Nagaland Power Dept.



India Meteorological Department (IMD)





Power and Electricity Department of State of Mizoram





Raipur Nagar Nigam Transport Limited



Department of Agriculture Government of West Bengal



Bilaspur Municipal Corporation



Mangalore City Corporation



Rural Electrification Corporation



Mangalore Electricity Supply Company (MESCOM)



சென்னைக் குடிநீர் வாரியம் CHENNAI METRO WATER



Bhava Atomic Research Center (BARC)





Gujarat Energy Transmission Corporation Limited

STRATEGIC ALLIANCES & PARTNERS























